


Post-it Supersticky Easelpad Tableau à Feuilles Mobiles Supercollantes Superadhesivas bloc de Hojas reposicionables

Circulation/Comments

SYNC traffic signals throughout Network to maximize flow and reduce pollution, Yuri

CIRCULATION

Protected bicycle lanes



Calming traffic areas for pedestrians and cyclists

- Brush Clearance under Edison lines North of Princeton

Dublic Citywide wifi You (Smart City)

Provide/Pacilitate grants for residential solar/bettern

Transit along major traffic areas to reduce conjection + increase mover for residents

-Evac route limited on Hedyland Court and along spring Rd.

-Sidewalk on Princeton

- Concerns re: Evacrostes on LA Ave bottlenecking

Access issues in fourtor Moorpark ' (onlege

Improve traffic flow (signals) when. C.A. Ave > Elk Run (Nof on Spring me WE MED) THE 52 23 NORAH FROM THE 23/18 FWY PANCETON TO FROMDINAY,

ALSO, THE NOTAL HILLS PKy EAST-WEST FROM WALNUT CONVERTO THE FRACEION INCROPINA CONSECTION FOR

5/B 5823/118 & E/B 118 VIA THE PRINCETON INTERATIONEE, MAPPED!

IN OFER DROBUE POTURE STATE & FERENCEWAING, WE MUST HAVE THESE ROALOWAYS MARRO, AS THEY HADEBEEN 1991-92

Require batterystocys in new doubprant


PLEASE MAP THE SPZ NORTH TO BROADWAY IN THE ROW THAT IS ALDEADY DEDICATED. ALGO MAP THE NORTH HUS PKM FROM SMANY TO PRINCETON TO FACULTATE A TRUE BECENAY ATOMAS THE CITY.

Need to plan for The extenter of HWI 23 north to Brondway Ref from where FWY 23 Torns ent and becomes EWY 118. Needs to be report for fitting

Plan for The Worth Hills Parkery to come traffic est and west for AMILS traffic comety on has Angeles Area

pave the gravel paths along arrayo + allow bike traffic

golf Juston




stormwater Address hash from (homeless) + misuse of open waterways Circulation/Comments

SYNC traffic signals throughout Network to maximize flow and reduce pollution, Yuri

CIRCULATION

Protected bicycle lanes



Calming traffic areas for pedestrians and cyclists

- Brush Clearance under Edison lines North of Princeton

Dublic Citywide wifi You (Smart City)

Provide/facilitée grants for residential solar/bettern

Transit along major traffic areas to reduce conjection + increase more for residents

-Evac route limited on Hedyland Court and along Spring Rd.

-Sidewalk on Princeton

-Concerns re: Evacrostes on LA Ave bottlenecking

Access issues in fourtof Moorpark (onlige Improve traffic flow (signals) botun. C.A. Are > Elk Run (Nof on Spring me WE MED) THE 5273 NORAH FROM THE 23/18 D FROADNAY,

ALSO, THE NOTAL HILLS PKy EAST-WEST FROM WALNUT CONFA, TO THE PENCETON INVESTIGATION OF STREET

5/B 5R73/118 & E/3 1/8 VIA THE PENCETON INTERAFFICE, MAPPED!

IN PLANT DRIENE HOTURE STATE & FERENCEWAING, WE MUST HAVE THESE ROADINGS MARRED, As they HADERED 1991-92

Require battomystocys in new doublement

PLEASE MAP THE SP23 NORTH TO BROADWAY IN THE ROW THAT IS ALDEATSY DEDICATED. ALGO MAP THE NORTH HUS PKING FROM SMANY TO PRINCETON TO FACHTATE A TRUE BELIEVAY ATOVAD THE CITY.

Need to plan for The extenter of HWI 23 north to Broadway Rd from where FWY 23 Toras est and becomes FWY 118. Weeds to be mapped for fittinging

Plan for The Worth Hills Parkage to come traffic cost and west for ANII8 traffic cornetly on her Auseles Area

pave the gravel paths along arroyo + allow bike traffic

stormwater

Address trash from (homeless) + misuse of open waterways



COMMENTS/CONSERVATION

* Caltrans wildlife crossing Signs "slow-down"

* Pets on leash in / near wildlife areas

Agreed!

* Monarchs?

X Community Gardens Native Domonstrations Gardens

* Alternatives to Art. turf (possible ban)
education

* Local produce / buy local polices (Econder) -Alliance for Democracy-Vermont.

and setramis Inaturalist

Torf Art. - may be banned in some Cities

Bio Blitz like Similer - education/ outrende

form

more specifica, O- Climate Action Plan



SUPERSTICKY **EASEL**PAD
TABLEAU **À FEUILLES** MOBILES SUPERCOLLANTES
SUPERADHESIVAS BLOC **DE HOJAS** REPOSICIONABLES



25 IN/P0 x 30 IN/P0 63,5 cm x 76,2 cm 5.2 SQ FT/Pl² (0,48 n

Economic Development

Local Alliance
Buy Democry
Local
Formo

Streamline developer process MURRASE CORPOSE CONTROL CONTRO

Policy 5.2 should be before 5.1



25 IN/P0 x 30 IN 63,5 cm x 76,2 c 5.2 SQ FT/Pl² (0, Im²)

311

COMMENTS/LAND USES

Tiny house village for people with out homes

Native garden (demo for public) Community Garden Small Lots - (2500-4000 th)

Reduce infrastructure Costs / Water useage.

Increases affordability Decause allows poilders
to build more homes that have prices
achievable by people with good paying jobs. This
would allow homes to be able to be purchased by
people downsizing, families, people starting out.

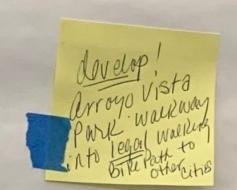
Allow more structure on each lot. Reduce Set back
reguirements.

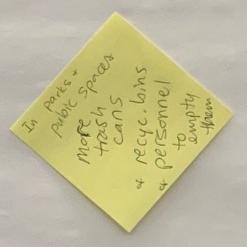
Trever height himitations on all structures (IS




COMMENTS/OPEN SPACE, PARKS

Are there Plans to include wildlife crossings?







paved bike/hiking for recreation in nature

demand. se. ed acce ional ac Plan. ontrol a rties uns ng and c nability for

1.1: Park standard

arks an

e facilities

levelopm

quity.

rograms s ent and pl onal diver

100rpark's ise agreen on partner e provision d assisted of ervices.) quality he ealth litera curity. rticipation. esources. and lifelong

ks and F

and vapin

nulti-use tra arks and op notorized ci

ing. f trails. onnection. ation of Arro ters.

trails in new





Safety & Noise Comments

- Higher noise levels along 23/118 corridors. //
- Concern about flooding along the Arroyo.
- No vegetation within 5 feet to ensure defensible space.
- Ability for mass evacuation in an emergency (wild fire) 4) timing

LD Solution: Widening & Moorpark Road S. after YMCA

DSB SR 323 North

D Widening Princetion

- Water + housing
- Concern about rail line Noise
- Homeless Hrash near Arroyo in flood zone

Is there anguay the city can pet Some regulations on weed smoking, too much weed Pollution around my dwelling,

- New Evacuation route: E. Spring road

Campus Park N. of Innceton

Comments



Station: Safety goals and policies
Station: Safety goals and policies Policy #/Topic: Fire Safety
Comment five -5 teet no vegetation
for defensible space especially in high five Severity Zones
in healt fire Sollect 17 mes
The second correspond
Station: Conservation
Policy #/Topic:
Comment:
· · · · · · · · · · · · · · · · · · ·
Station:
Policy #/Topic:
Comment:

Comments



Station: Conservation
Policy #/Topic: 7.5 Edible gardens
Comment: Compost bin promotion
Compost training
9
· · · · · · · · · · · · · · · · · · ·
et en
Station: Consertation
Policy #/Topic: 1.18 Wild Le Corridors
Comment: protection for wildlife -
wildlife crossing slowdown on 118 signs.
work with Cal trans on this
MES :
No.
65
Station: Conservation
Policy #/Topic: <u>Soal 7/8</u>
Comment: en courage 10 cal fixed use
In Schools Restairants etc.
from 10 cal farmes

Comments



Station: <u>Economic</u> <u>Development</u>
Policy #/Topic: Goal 1 - Robust Local Economy
Comment: Policies 1.1-1.7 and Current General
Plan Update. The GPU update in its present form as.
13, is set up to be status quo.
Work force housing should be different than Subsid.
affordable house (Litec) Litec is not Workforce House
Conversion of office space to housing, Convert Retail to
mixed use flex zoning would be helpful to streamline
development process in the Cti.
development process in the Ct. Height Limitations are too low, Lot coverages ratios to narrow Station: IN scope.
Station: 1N scope.
Policy #/Topic: Work with County for Convention? Comment: Tourism Center at Happy Camp Pak. Residential Lot Sizes should be smaller - 2580-4500#
Comment: 1000 ism Center at Auppy Camp Park.
Residential lot Sizes should be smaller - 2500-45004
Station:
Policy #/Topic:
Comment: